

Team Leaders Meeting

Day 1 - Sunday, August 20th Sprint distance

World MTB Orienteering Championships Junior World MTB Orienteering Championships 18 – 27/8/2023 > Jičín / Czechia / Europe

wmtboc2023jicin Veřeiné informace info@wmtboc2023.cz



Roll-call

Federation	Men	Women	Team Officials	Total
🎦 Australia	2			2
E Austria	6	1	3	10
📥 Bulgaria	3	5	3	11
🛌 Czechia	10	8	3	21
E Denmark	3	3		6
- Estonia	6	2	1	9
+- Finland	8	8	2	18
France	5	4	2	11
Germany	4	1		5
🗮 Great Britain		1		1
Hungary	1	1		2
Israel	1			1
Italy	4		1	5
• Japan	3	2		5
Eatvia	3			3
📥 Lithuania	5	4	1	10
∺ Norway	1		1	2
Poland	3	2	1	6
Portugal	4	1		5
💼 Slovakia	3		1	4
💶 Spain	3	3	1	7
Hange Sweden	3	3	1	7
Switzerland	4	3		7
	2	2		4
Inited States	1			1
Sum	88	54	21	163

World MTB Orienteering Championships

Junior World MTB Orienteering Championships

18 – 27/8/2023 > Jičín / Czechia / Europe

@ info@wmtboc2023.cz



Officials

Pavel Musil Jiří Putík Magnus Wallenborg Milan Meier Michal Hons Event Director Sport/Technical Director IOF Senior Event Advisor (SWE) National Controller Sprint course setter

JURY members:

Anke Dannowski (GER) Keith Dawson (GBR) Milan Meier (CZE)

World MTB Orienteering Championships Junior World MTB Orienteering Championships 18 – 27/8/2023 > Jičín / Czechia / Europe



Sprint day – Time schedule

Event office open (Event Centre)	10:00-12:00
Start quarantine opens Last entry into the quarantine zone	10:30 12:00
Start of the sprint distance event Flower ceremony (TV) at sprint event centre	12:00 16:25
Prize giving ceremony (EC)	19:00-19:30
Open race (Sprint)	17:00-19:00



Travelling to the competition's centre – from south part of Jičín, from the main road nr. 16 use exit JIČÍN - JIH. Respect embargoed areas.

Parking – GPS 50.4375214N, 15.3480697E Marked with signs, please follow the instructions from marshals.

It is not allowed to park anywhere else in the city of Jičín, only dedicated official parking areas are allowed.

Distance from parking to the Quarantine area: up to 200 m (walk) Distance from parking to the finish arena: 250 m (walk)

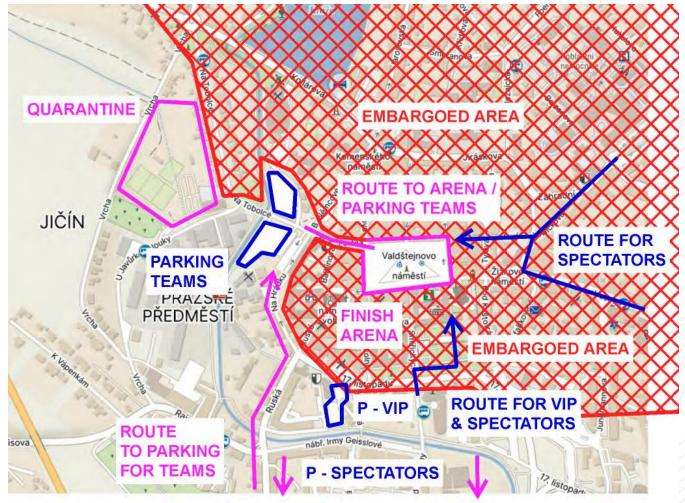
Riders and coaches are not allowed to visit the finish arena before entering the quarantine zone. Competitors must enter the quarantine zone before the relevant deadline time-limit; otherwise they will not be allowed to participate in the race.

info@wmtboc2023.cz









World MTB Orienteering Championships Junior World MTB Orienteering Championships 18 – 27/8/2023 > Jičín / Czechia / Europe

info@wmtboc2023.cz





Veřejné informace

info@wmtboc2023.cz

wmtboc2023.cz

World MTB Orienteering Championships Junior World MTB Orienteering Championships 18 - 27/8/2023 > Jičín / Czechia / Europe



Sprint day – Quarantine

Start quarantine:

Start quarantine open10:30Last entry into the quarantine zone12:00

Warm-up area is a part of quarantine zone. Quarantine facilities - toilets, tents, refreshment (water) Prestart is situated in the north part, path to the start is marked by blue/white ribbons Distance from prestart to start corridors is 1700m, max. 8 minutes to ride.

😏 wmtboc2023jicin

Before leaving prestart – CLEAR & CHECK your SIAC and selected athletes will be asked to wear a GPS unit.

GPS units will be distributed in a quarantine zone. List of athletes, that will be riding with a GPS, will be uploaded to event's web site. GPS unit must be worn in a special vest provided to each team or in a special pocket on the back, which holds the unit in a vertical position. GPS units must be returned in the finish area.

Veřejné informace

info@wmtboc2023.cz

wmtboc2023.cz

There will be no finish quarantine. World MTB Orienteering Championships Junior World MTB Orienteering Championships 18-27/8/2023 > Jičín / Czechia / Europe



Sprint day – Quarantine

Team bags:

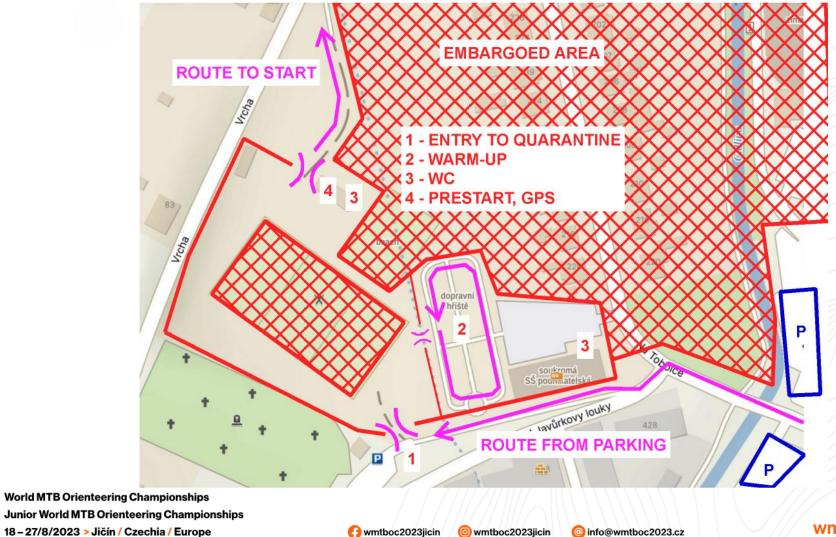
Riders' clothes and other personal belongings will be transported from a quarantine to the finish arena. Please, put your items into appropriate bag/backpack and sign it with your start number and national team acronym (CZE, FRA, SWE...).

Please, do not send large or heavy items (service tools, bike spare parts, suitcases etc.!

No bottles with refreshment to be delivered.



Sprint day – Quarantine



Veřejné informace



	Length	Optimal route	Controls	Climb
W20	5,8 km	6,6 km	24	75 m
W	6,9 km	8,3 km	31	90 m
M20	6,8 km	8,1 km	28	80 m
Μ	7,6 km	9,3 km	35	90 m

Time limit: 60 minutes

Map scale: 1:5000, contours 5m, waterproof paper Map size: 30x34 cm, excemption approved by SEA Map specs: ISMTBOM 2022, revision 2/2023 No map change or turn. No refreshment during the race.

Map example:



Estimated winning time

19 minutes

22 minutes

19 minutes

24 minutes

World MTB Orienteering Championships Junior World MTB Orienteering Championships 18 – 27/8/2023 > Jičín / Czechia / Europe

info@wmtboc2023.cz



Sprint day – Punching & backup

Punching system – SportIdent SIAC, Long range Backup punching system – SportIdent contact Backup for competitors – second SIAC

Recommendation from SportIdent: Keep approx 30 cm distance between cards, when you wear two SIACs to keep maximum reliability, if possible.

CONTROLS





Anti-theft card

World MTB Orienteering Championships Junior World MTB Orienteering Championships 18 – 27/8/2023 > Jičín / Czechia / Europe

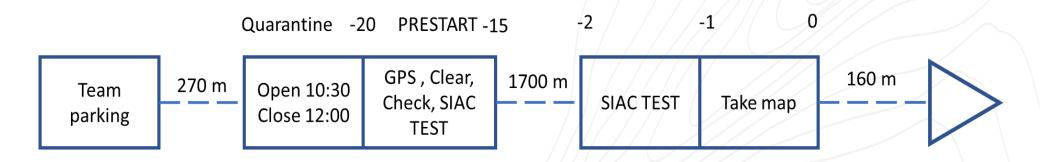




info@wmtboc2023.cz



Sprint day – Starting procedure



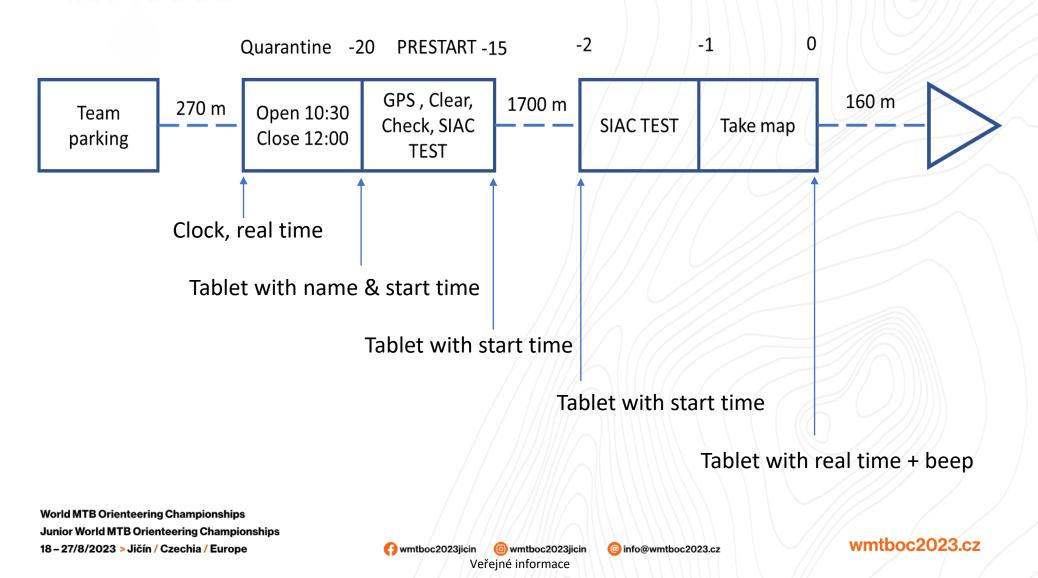
Start interval: 2 minutes for all categories.

World MTB Orienteering Championships Junior World MTB Orienteering Championships 18 – 27/8/2023 > Jičín / Czechia / Europe

info@wmtboc2023.cz



Sprint day – Starting procedure





Sprint day – Start draw for long distance

Deadline for name and primary SI card number entries is always 12:00 one day prior to the race day in IOF Eventor = 21.8, 12:00 The same deadline applies to the selection of starting group (early, middle, late) for JWMTBOC classes.



All courses contain compulsory routes, marked by red ribbons or a corridor in the terrain. In the map the compulsory route is marked by symbol 707 Marked route (purple).

For better map readability, asphalt narrow roads inside parks or private zones are mapped with the symbol 816: Path, fast riding.

Example:





World MTB Orienteering Championships Junior World MTB Orienteering Championships 18 – 27/8/2023 > Jičín / Czechia / Europe

() wmtboc2023jicin () wmtboc2023jicin Veřejné informace

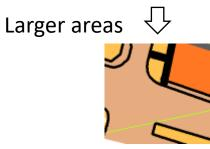
info@wmtboc2023.cz



Generalization – grass areas

Examples:





World MTB Orienteering Championships Junior World MTB Orienteering Championships 18 – 27/8/2023 > Jičín / Czechia / Europe



Typically sidewalks's edges




wmtboc2023.cz

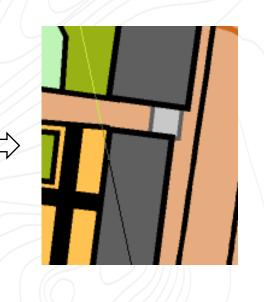
() wmtboc2023jicin () wmtboc2023jicin Veřejné informace info@wmtboc2023.cz



Underpass, possible to drive through – mapped as symbol 522 Canopy

Example:





World MTB Orienteering Championships Junior World MTB Orienteering Championships 18 – 27/8/2023 > Jičín / Czechia / Europe



Sprint day – Restrictions

Off-track riding (including running and walking with the bike) is prohibited during all races, except map symbols where riding is permitted!

Also cutting is strictly prohibited.

World MTB Orienteering Championships Junior World MTB Orienteering Championships 18 – 27/8/2023 > Jičín / Czechia / Europe



The following symbols (ISMTBOM 2022) will be used to show where off-track riding (or movement) is permitted.

501 Paved area (tarmac or gravel)	827 Narrow ride, permitted to ride: fast riding	
824 Open land, permitted to ride	829 Narrow ride, permitted to ride: slow riding	
825 Forested area, per- mitted to ride	830 Narrow ride, permitted to ride: very slow riding	
826 Rough open land, permitted to ride	All other off-track areas are	i forbidden!

World MTB Orienteering Championships Junior World MTB Orienteering Championships 18 – 27/8/2023 > Jičín / Czechia / Europe

info@wmtboc2023.cz



Sprint day – SAFETY/FAIR PLAY

Unclear boundaries marking in terrain

Marked boundary – rideable area



World MTB Orienteering Championships Junior World MTB Orienteering Championships 18 – 27/8/2023 > Jičín / Czechia / Europe



() wmtboc2023jicin () wmtboc2023jicin Veřejné informace info@wmtboc2023.cz



Sprint day – SAFETY

Sprint event area is situated in residential urban area. The tracks are extremely fast but riders will not always be able to see what is around the corner or bend of the track. There will be marshals in most critical places who will use a whistle to warn the riders to prevent collision with other rider if they approach the same crossing from different directions. Watch out for high curbs.

Examples

Dangerous stairs marked by two exclamation marks in the map and also in terrain by sign with exclamation marks.



Stairs when entering or leaving forest area



World MTB Orienteering Championships Junior World MTB Orienteering Championships 18 – 27/8/2023 > Jičín / Czechia / Europe

info@wmtboc2023.cz



Sprint day – SAFETY

The residential area will be closed for the traffic during the sprint race - nevertheless there might be some cars parked or slowly moving which might become an unexpected obstacle.

Please also watch out for pedestrians – especially in the city center and around the athletics/football stadium.



Sprint day – DOPING

Please read AD information given in Bulletin #4.

Call for AD testing may happen any time.

World MTB Orienteering Championships Junior World MTB Orienteering Championships 18 – 27/8/2023 > Jičín / Czechia / Europe



Sprint day – OTHER

Starting bibs

Starting bib will be given out to each competitor for each discipline. The starting bib has to be placed in the front of the bike, tapes to fit the numbers will be distributed with bibs.

Complaints

Complaints may only be made by accredited team officials or competitors, at the finish as soon as possible after the incident or at the latest at 17:00. Complaints received after this limit will be considered if there are valid exceptional circumstances (described in the complaint). Any complaints shell be made in writing to the organizer – in that case please contact staff in the finish.



Sprint day – OTHER

Flower ceremony

Will be organized flower ceremony (for TV live coverage) at the finish arena at 16:25. There will be awarded first 3 best placed competitors in categories M and W. In line with IOF rules podium finishers are requested to dress in team uniforms. We ask all medalist to be present near the podium 5 minutes before the ceremony.

Prize giving ceremony

Will be organized giving ceremony at the Event Centre at 19:00. There will be awarded first 6 best placed competitors in each category. In line with IOF rules podium finishers are requested to dress in team uniforms.

Catering service (food ordered by teams in advance) will be available at the finish arena.



Sprint day – OTHER

Hourly weather forecast for Jičín served by yr.no

07	*	19°	2 🛩	Light breeze from east	
08	*	22°	2 🌾	Light breeze from east	
09	*	24°	1 🔨	Light air from south east	
10	<u>گ</u>	26°	1 🗡	Light air from south west	
11		27°	1 →	Light air from west	
12	*	27°	2 →	Light breeze from west	
13	*	29°	1 →	Light air from west	
14	*	30°	1 →	Light air from west	
15	*	30°	1 🛪	Light air from west	
16	*	30°	1 🖌	Light air from north west	
17	<u>گ</u>	30°	2 🍾	Light breeze from north west	
18	*	30°	1 🔸	Light air from west	
19	<u>گ</u>	28°	1 🗡	Light air from south west	

World MTB Orienteering Championships Junior World MTB Orienteering Championships 18 – 27/8/2023 > Jičín / Czechia / Europe



Thank you & GOOD LUCK!

World MTB Orienteering Championships Junior World MTB Orienteering Championships 18 – 27/8/2023 > Jičín / Czechia / Europe

info@wmtboc2023.cz